

LAKE 2012: National Conference on Conservation and Management of Wetland Ecosystems



03

LAKE 2012

06th - 09th November 2012 School of Environmental Sciences Mahatma Gandhi University, Kottayam, Kerala

In association with

Energy and Wetlands Research Group, Centre for Ecological Sciences, Indian Institute of Science, & Development, Mahatma Gandhi University, Kottayam, Kerala Bangalore

Biodiversity: Western Ghats rivers and wetlands

Seasonal Wetland Flora of the Laterite Plateaus of Coastal Uttara Kannada

G.R.Rao¹, G. Krishnakumar², M.D. Subash Chandran¹ and T.V. Ramachandra¹

¹Energy & Wetlands Research Group, Centre for Ecological Sciences, Indian Institute of Science Bangalore – 560 012, INDIA ²Department of applied Botany, Mangalore University, Mangalore **Tel:** 91-80- 22933099/22933503 (extn 107) **Fax:** 91-80-23601428/23600085/23600683[CES-TVR] E-mail: grrao@ces.iisc.ernet.in; mds@ces.iisc.ernet.in; cestvr@ces.iisc.ernet.in http://ces.iisc.ernet.in/energy

Low altitude (<100 m) flat topped laterite hills and plateaus abutting part of Central Western Ghats, in the coastal district of Uttara Kannada in Karnataka, are often considered a harsh, infertile and barren terrain covered with mostly scrub or isolated stunted clumps of bushes and hardy, dwarfish trees. All the while ignored was the rich seasonal life of rare herbal flora during the June to September period, when these plateaus on account of torrential rains turn into a network of seasonal pools and streams and slimy, algal covered shallow wetlands. These seasonal wetlands seldom ever studied, where surveyed from floristic and ecological angles during the rainy weather of 2012. The fertility of the substratum is reflected in the predominance among the herbs of the insectivorous Utricularia spp. And to lesser extent Drosera indica and D. burmanii. Partial parasitic scrophulariace herbs like Ramphicarpa longiflora, Striga lutea, S. gesneroides, Sopubia delphinifolia etc. also indicate the prevailing nutrient stress situation. The laterite expanses are notable for several endemic herbs such as Eriocaulon fysonii, E. lanceolatum, E. cuspidatum, Rotala malampuzhensis, rare grasses like Danthonidium gammiei and threatened endemic hydrophyte *Wisneria triandra*, and many more interesting species. Whereas pockets of soils amidst rocks have perennating tuberous herbs like Ceropegia spp., Euphorbia acaulis, Curculigo orchioides, Theriophonum dalzelli, Ophioglossum spp. Etc. hardy perennial herbs like Lepidagathis • rostrate persist alive on eroded and porous boulders. As these laterite formations adjoining villages and towns have been subjected to encroachments, quarrying, removal of brushwood and trees, overgrazing by cattle and conversions into monoculture of Acacia auriculiformis, we put forth proposal for conservation of some of the stretches of these unique formations, on the basis of their special biotic communities, into conservation reserves.

Keywords: Coastal Ecosystems, wetland flora, laterite plateau

INTRODUCTION

'Laterite' is the Latin word for brick. Francis Buchanan (1807) described laterite for the first time in Angadipuram in Kerala. Generally laterites are noted for their presence of large amounts of hydrated iron, aluminum and manganese oxides and harden on exposure to air; in wet conditions they are softer, and can be cut easily, cured and used as bricks. Bourgeon (1989) considers laterites/lateritic soils as characteristic of the coastal hinterland of Western Karnataka. This hinterland is formed by the dissection of old laterized geomorphic levels. In this geological relief closer to the coast are laterite capped mesas (tablelands with steep sides). These hardened flat topped, laterite highlands, seldom ever increasing 100 m in heights are striking features of the coast of southern Uttara Kannada. These tablelands on closer look are rugged in nature with microheterogenity of protrusions, flatness and depressions, and in places interrupted with quarries from which bricks for construction are cut out. The convex portions are totally eroded, dark and honey combed in appearance, and nearly bare of any kind of vegetation, except certain hardy shrubs and dwarfish trees like Sapium insigne, Flacourtia indica, Ficus arnottiana etc., the latter a remarkable plant which has roots clinging on firmly to the rock boulders which are practically destitute of soil. The depressed areas and shallow pits having thin layer of soil turn into a veritable treasure trove of herbaceous flora during the peak of rainy season, especially from end June to mid-September when the laterite plateaus as a whole turn into a carpet of greenery, of marshes and bogy places and flatter portions all covered with a rich and rarely explored flora of bewildering diversity, a picture of which is presented here. This study

highlights the present status of some laterite plateaus in coastal Uttara Kannada in relation to their floral diversity, endemism and, their threatening anthropogenic pressures in coastal Uttara Kannada.

MATERIALS AND METHODS

The work was carried out in the Uttara Kannada district (74[°] 9' to 75[°] 10' E and 13[°] 55' to 15[°] 31' N) towards the northern coast of Karnataka State, South India (Figure 1). In Uttara Kannada, the Western Ghats are at their lowest elevations, not exceeding 600 m in most places with an occasional peak rising to 700 or 800 m from msl. The mountainous terrain come closest to the Arabian Sea in this district, where towards the north-west, in the Karwar-Ankola taluks, the promontories of the ghats even enter into the Arabian Sea. From Ankola taluk in the north through Kumta, Honavar to Bhatkal taluk in the south, these spectacular coastal formations of flattened table lands and gently rising low hills of laterite, were sampled in 12 localities (Table1). All the study sites were below 100 m altitude, some bordering the sea shore the other within few km eastwards into the hinterlands. Although there is sparse growth of woody, perennial plants, both shrubs and dwarf trees, which are of commoner kind, our studies were mainly focused on the herbal flora of the rainy season.

RESULTS AND DISCUSSION

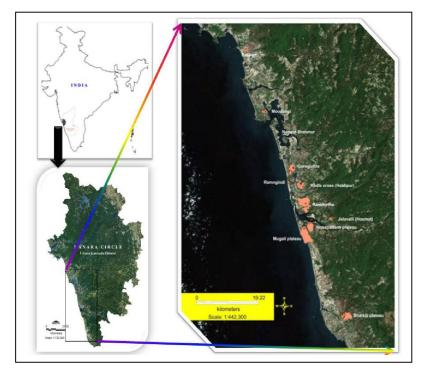
Plant Diversity

A total of 140 species of flowering plants under 44 families, most of them herbaceous, and some woody species were inventorised. Family Poaceae had the highest number of species (19) dominated by *Dimeria, Arundinella, Eragrostis* etc. (Figure

2); these grow well where soil cover is reasonably good. Predominantly grassy places had good mix of leguminous herbs (15 sp) notably of the genera Geissaspis, Smithia, Zornia, Crotalaria etc. Marshy areas and wet soils were dominated by Scrophulariaceae herbs (12 species) which occurred in association with many members of similar habitats from Cyperaceae, Eriocaulaceae etc. Of the eight species of Eriocaulons four species were endemics to the Western Ghats-west coast. Neanotis foetida of Rubiaceae and Murdannia semeteris of Commelinaceae were sometimes the only herbs on few mm of wet soils on laterite. Euphorbiaceae had 6 species of which Euphorbia fusiformis, a herb with large thick

leaves and fairly large tuberous perennating root, was very rare. Nowhere else could occur congregations of insectivorous herbs except on wet laterites, with at least six species of bladderworts (Utricularias) and two of sundews (Drosera indica, Drosera burmanii). Whereas these of Lentibulariaceae and Droseraceae compensate for the rain washed nitrogen deficient soils through supplementary nutrition of insectivory, the predominance of leguminous herbs is due to their association with N-fixing bacteria in their roots. Semi-parasitism is a striking feature to compensate for nutritional deficiency especially in the *Strigas*, *Sopubias* and Ramphicarpa of Scrophulariaceae.

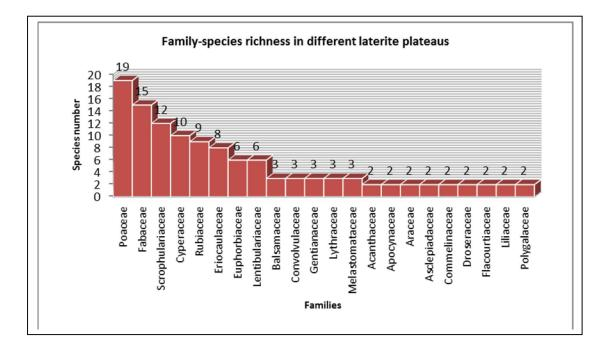
Figure 1: Localities of laterite flora studies (depicted on Google imagery in reddish hue)



Sn.	Study localities	Taluk	Lat	Long	Elevation (m)
1.	Belekere	Ankola	14.70335	74.28675	53
2.	Bhatkal plateau	Bhatkal	14.01586	74.56985	95
3.	Chippihaklu (Navilgon)	Honavar	14.35763	74.43599	74
4.	Hosapattana plateau	Honavar	14.25101	74.47056	62
5.	Jalavalli (Hosmat)	Honavar	14.2657	74.53316	85
6.	Kadle cross (Haldipur)	Honavar	14.3458	74.4503	76
7.	Mugali plateau	Honavar	14.23678	74.45347	55
8.	Ramthirtha	Honavar	14.3017	74.45791	66
9.	Goregudda	Kumta	14.38729	74.41229	70
10.	Moodangi	Kumta	14.53949	74.34276	63
11.	Nagoor-Brahmur	Kumta	14.50173	74.42188	27
12.	Ramangindi	Kumta	14.36093	74.4084	71

Table 1: Study localities in coastal Uttara Kannada

Figure 2: Family-species richness in laterite plateaus (families with minimum 2 species represented)



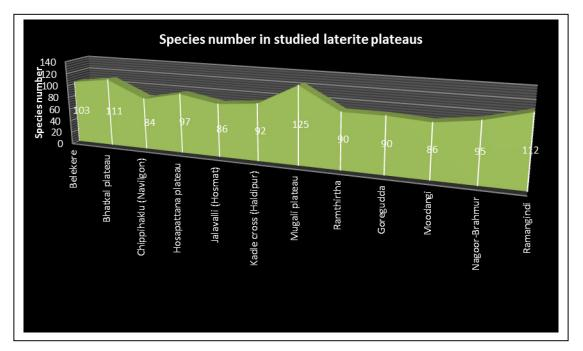
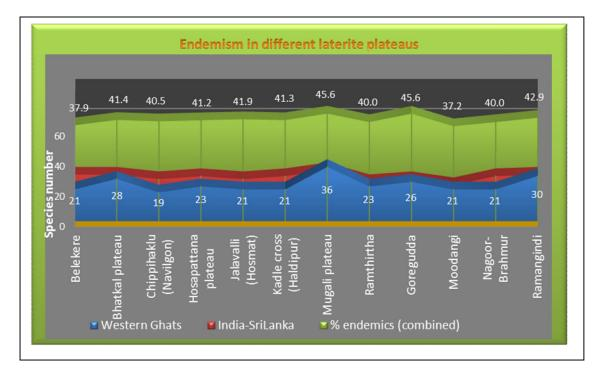


Figure 3: Total species number catalogued from 12 laterite plateaus of Uttara Kannada

Figure 4: Western Ghats, India-Sri Lanka and combined endemism percentage in different laterite plateaus



Sn.	Species	Distribution in India	Reference
1.	Eriocaulon madayiparense	Kerala	Swapnaet.al. (2012)
2.	Chamaesyce katrajensis	Kerala	
3.	Dipcadi goaense	Maharashtra	Prabhugaonkar et.al. (2009)
4.	Eriocaulon belgaumensis	Karnataka	Shimpale, et.al. (2010)
5.	Eriocaulon epedunculatum	Maharashtra	Yadav, et. al.(2008)
6.	Eriocaulon kannurense	Kerala	Sunil et. al. (2012)
7.	Eriocaulon sivarajanii	Kerala	Ansari R and Balakrishnan N.P (2009)
8.	Justicia ekakusuma	Kerala	Pradeep et.al. (1991)
9.	Lepidagathis keralensis	Kerala	Madhusoodanan P.V and Singh N.P. (1992)
10.	Lindernia madayiparense	Kerala	Narayanan et. al. (2012)
11.	Nymphoides krishnakesara	Kerala	Joseph K.T and Sivarajan V.V (1990)
12.	Paracautleya bhatii	Karnataka	Smith R.M (1977)
13.	Rotala malabarica	Kerala	Pradeep et. al. (1990)

Table 2: Some newly discovered and threatened species from the laterites of Western India

Species richness

Most lateritic plateaus were rich in especially seasonal herbs; higher richness occurred in Mugali of Honavar taluk (125 sp.), followed by Ramangindi of Kumta (112 sp.) and Bhatkal plateau (111 sp.) (Figure 3). Mugali and Bhatkal are associated with rare kind of wildlife, especially for pangolin, and mouse deer. *Utricularia's and Eriocaulons* and scores of other herbs in their mass flowering render great scenic beauty to the laterite plateaus during the peak of rainy season.

Richness in endemic and rare species

Endemism among seasonal herbs was exceptionally high, contrary to otherwise bleak and infertile nature of the terrain. Details regarding endemic number of Western Ghats (including west coast), and of India-Sri Lanka together as well as total endemism percentage are depicted in the (Figure 4). Mugali plateau peaks in respect of Western Ghat endemics (36 sp.) followed by 30 of Ramangindi and 28 of Bhatkal. This is the first study of its kind for coastal Karnataka laterites bringing out their exceptional seasonal biodiversity and endemism. Recent years witnessed a spate of reports on new species of herbs from the laterite plateaus of Western India, including a new genus *Paracautleya bhatii* (Table 2). While the conservation status of many of these is yet to be evaluated *Rotala malabarica* and *Justicia ekakusuma* have figured in the IUCN Red List (2012) as Critically Endangered.

Species assemblages

The laterite hills have some characteristic woody perennial elements of stunted trees and shrubs as well such as *Sapium insigne, Strychnos nuxvomica, Zizyphus mauritiana, Grewia microcos, Flacourtia montana, Ficus arnottiana, Memecylon edule, Aglaia eleagnoidea* etc. The wetter valleys in between have more evergreen species which also might occur in the interior ghat forests. The wet season brings to the fore several microhabitats with their assemblage of characteristic species. Whereas seasonal, shallow bogs like habitats are characterized by *Eriocaulon cuspidatum*, *Weisneria triandra*, marshy areas have *Utricularias's* and more members of *Eriocaulon* (Figure 5). As water, the most critical factor for prolific herbal richness dry up soon after the end of rains, the seasonal herbs wither away furnishing a browner hue to the terrain, leaving behind only hardy herbs that cling on to life like xerophytes like *Lepidagathis prostrata* of Acanthaceae. Many plants of which the aerial green shoots appear in the rains have perennating tubers or bulbs in shallow soils; for e.g. *Euphorbia fusiformis, Curculigo orchioides, Iphigenia indica, Tacca pinnatifida, Theriophonum dalzelli* etc.




Figure 5: Glimpses of plant diversity of laterite plateaus in coastal Uttara Kannada

Conclusions

Formations of lateritic terrain along the South Indian west coast probably began about 90 million vears ago with the separation of India from Madagascar, the steep escarpment side of the Western Ghats subjected to erosion and eroded materials getting deposited on the coast. In the course of time characteristic floral elements including the evergreen forest elements from the Western Ghats, colonized this terrain, as their relics to this day reveal. The beginnings of agriculture along the west coast, three millennia ago, was marked by the clearances of coastal hills and plateaus for shifting cultivation and savannization, intensifying the formation of laterite, with the exposure of tropical iron-rich, clayev soils alternatively to wet and dry climates. Laterites, for the first time described by Francis Buchanan (1807) from Angadipuram in north Kerala in 1801, are monumental geological formations requiring greater attention from conservationists, especially for their unique plant community. Unfortunately, being considered as an infertile and barren terrain, great portions of these are getting planted with monocultures of exotic Acacia auriculiformis and cashew (Anacardium occidentale), as well as used for quarrying building stones and utilized also rampantly for human settlements. Serious attempts along all of the Indian west coast to map species rich areas of unique laterite communities for conservation. We have already submitted to the Government of Karnataka proposal for consideration of Mugli and Bhatkal lateritic plateaus as Conservation Reserves (Chandran et. al. 2012).

References

- Balakrishnan, V.C, Palot M.J. and Rajesh K.P. 2010. Observation on the Flora of Madayipara midland laterite hill in Kannur district. Kerala, *Malabar Trogon*, 8 (2 &3): 14-29.
- 2. Bourgeon, G. (1989). *Explanatory Booklet on* the Reconnaissance Soil Map of Forest Area:

Western Karnataka and Goa; 1st ed., Institut Francais de Pondecherry.

- Buchanan, F. (1807). A Journey from Madras through the Countries of Mysore, Canara and Malabar. Asian Educational Services, first reprint, 1988, New Delhi, Madras, 3 volumes.
- Chowdhury, M.K.R., Venkatesh, V., Anandalwar, M.A. and Paul, D.K. (1965). Recent concepts on the origin of Indian laterite. *Memoirs of the Geological Survey of India*, 31A(6)
- Shimpale, V.B., &Yadav.S.R. (2010). *Eriocaulon belgaumensis*-a new species of Eriocaulaceae from the Western Ghats of India. *Kew Bulletin*. Vol. 65-337-339.
- 6. Geological Survey of India, (1994). Detailed information on Bauxite in India. GSI, New Delhi.
- Joseph K.T, Sivarajan V.V. (1990). A new species of Nymphoides from India. *Nordic J.Botany* 10: 281-284.
- 8. McFarlane, M.J. (1976). *Laterite and Landscape*. Academic press, San Diego.
- Ollier, C.D. and Sheth, S.C. (2008). The high Deccan duricrusts of India and their significance for the laterite issue. *J. Earth Syst. Sci.* 117(5), 537-551.
- Prabhugaonkar, A., Usha S. Yadav, and M.K. Janarthanam. (2009). *Dipcadi goaense* (Hyacinthaceae)- a new species from the foothills of the Western Ghats, India. *Kew Bulletin* Vol.64: 743-746.
- Pradeep A.K, Joseph K.T, Sivarajan V.V.(1991). Justicia ekakusuma new species of Acanthaceae from peninsular India. *Rheedia*. 1: 40-43.
- Pradeep A.K, Joseph K.T, Sivarajan V.V. (1990). *Rotala malabarica*. A new species of Lythraceae from *India*. *Bot.Bull.Acad*. Sinica. 31:51-61.
- 13. Madhusoodanan P.V, Singh N.P. (1992). A new species of *Lepidagathis* (Acanthaceae) from South India. Kew Bulletin, 1: 19-22.

- 14. Ratheesh Narayanan, M.K., C.N. Sunil., M.K. Nandakumar., Sujana K.A., Jayesh P. Joseph and Anil Kumar N. (2012). *Lindernia madayiparense* (Linderniaceae)-A new species from Kerala, India. *International Journal of Plant, Animal, and Environmental sciences*. Vol-2, Issue-3.
- Ramakrishnan, M. and Vaidyanathan, R. (2008). *Geology of India*, Vol-1; Geological Society of India, Vol-1.
- Subash Chandran M.D., Ramachandra T.V., Joshi N.V., Rao G.R., Prakash N. Mesta., Balachandran C., Sumesh N. Dudani. (2012). *Proposal for Conservation of Two Lateritic*

Plateaus of Coastal Uttara Kannada., C.E.S., I.I.Sc., Bangalore.

- Swapna M.M., RajeshK.P., ManjuC.N., Prakash KumarR. (2012). Eriocaulon madayiparense (Eriocaulaceae) Phytokeys10; 19-23.
- Yadav, S.R, Potdar G. G., Anil Kumar, Otaghvari A.M. and Anand Sonkar. (2008). *Eriocaulon epdunculatum*, a new species of Eriocaulaceae from the Western Ghats, India. *Kew bulletin*. Vol.63: 503-505.